GRIFFITHS

Please find in this bulletin details of upcoming traffic management on the North Devon Link Road in January and February 2024.


There will be significant works carried out in the upcoming period. Most of the works will be carried out at night to minimize disruption to the travelling public. We will continue to update you via separate bulletins with more detail of the works.

We apologise for any inconvenience

Night Closures - Bish Mill to North Aller - Jan 2024

Day / Date	Start	Finish
Mon: 08.01.24	8pm	Tue: 09.01.23 - 6am
Tue: 09.01.24	8pm	Wed: 10.01.24 - 6am
Wed: 10.01.24	8pm	Thur: 11.01.24 - 6am

Please see Page 2 of this Traffic Bulletin for the Diversion Maps. Access to North Molton will remain open. We apologise for any inconvenience.



For all Traffic related matters 24/7 call Traffic Safety Control Officer (TSCO) Tel: 07889 225393*

Your Public Liaison Officer for the NDLR is Lynda Sudlow of Griffiths. She can be contacted: E: NDLR@alungriffiths.co.uk T: 0330 041 4637*

Calls are monitored out of normal work hours and a voicemail facility is available.

Please check out our project website:

community.alungriffiths.co.uk

If you would like to subscribe to receive future Newsletters and Bulletins, please click HERE and complete the online form for Mail Chimp. OR use this QR code:



SCAN ME

Calls to these numbers are charged at national call rates and included in inclusive minute plans from landlines and mobiles

> CONSIDERATE CONSTRUCTORS SCHEME









Northern Diversion - Bish Mill Roundabout to North Aller Roundabout



Southern Diversion - Bish Mill Roundabout to North Aller Roundabout







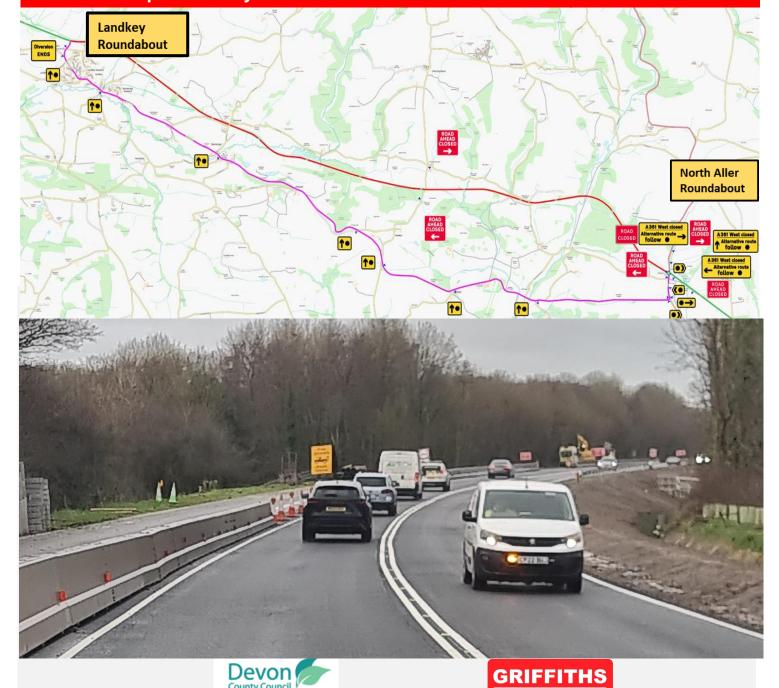


Night Closures – Landkey Roundabout to North Aller Roundabout – Jan 2024

Night work continues apace between Landkey Roundabout and North Aller Roundabout on the following dates for essential works, barrier removal and resurfacing. Please see below for the diversion map. We apologise for any inconvenience

Day / Date	Start	Finish
Mon: 15.01.24	8pm	Tue: 16.01.24 - 6am
Tue: 16.01.24	8pm	Wed: 17.01.24 - 6am
Wed: 17.01.24	8pm	Thur: 18.01.24 - 6am

Diversion Map - Landkey Roundabout to North Aller Roundabout





Night Closures – Bish Mill Roundabout to North Aller Roundabout – Jan 2024

Further essential works are planned at Borners Bridge, South Molton for the New Year. Please see dates below. Access to North Molton will remain open. Please see Diversion Maps on page 2 of this bulletin. We apologise for any inconvenience

Day / Date	Start	Finish
Thur: 18.01.24	8pm	Fri: 19.01.24 - 6am
Fri: 19.01.24	8pm	Sat: 20.01.24 - 6am
Sat: 20.01.24	8pm	Sun: 21.01.24 - 6am
Sun: 21.01.24	8pm	Mon: 22.01.24 - 6am

Night Closures – Landkey Roundabout to North Aller Roundabout – Jan/Feb 2024

Night work continues between Landkey to North Aller on the following dates for essential works and resurfacing. Please see page 3 of this bulletin for the Diversion Map. We apologise for any inconvenience

Day / Date	Start	Finish
Mon: 22.01.24	8pm	Tues: 23.01.24 - 6am
Tues 23.01.24	8pm	Wed: 24.01.24 – 6am
Wed: 24.01.24	8pm	Thurs: 25.01.24 - 6am
Thur: 25.01.24	8pm	Fri: 26.01.24 - 6am
Fri: 26.01.24	8pm	Sat: 27.01.24 - 6am
Mon: 29.01.24	8pm	Tues: 30.01.24 - 6am
Tues 30.01.24	8pm	Wed: 31.01.24 – 6am
Wed: 31.01.24	8pm	Thurs: 01.02.24 - 6am
Thur: 01.02.24	8pm	Fri: 02.02.24 - 6am
Fri: 02.02.24	8pm	Sat: 03.02.24 - 6am
Mon: 05.02.24	8pm	Tues: 06.02.24 - 6am
Tues: 06.02.24	8pm	Wed: 07.02.24 - 6am
Wed: 07.02.24	8pm	Thurs: 08.02.24 - 6am
Thur: 08.02.24	8pm	Fri: 09.02.24 - 6am
Fri: 09.02.24	8pm	Sat: 10.02.24 - 6am

Further Bulletins will be issued regularly to give more details and confirm dates





Closure of Side Road at West Buckland

Full 24 hour road closure is required to allow the upgrade of the existing junction. Works will include kerbing, drainage and full road construction. We apologise for any inconvenience. Please see the Diversion Map below.

Day / Date

Sunday: 11.02.24 to Full 24 hour road closure between Buckingham Leary, West Saturday 17.02.23 **Buckland and A361 West Buckland Junction**

Diversion Map - West Buckland Junction







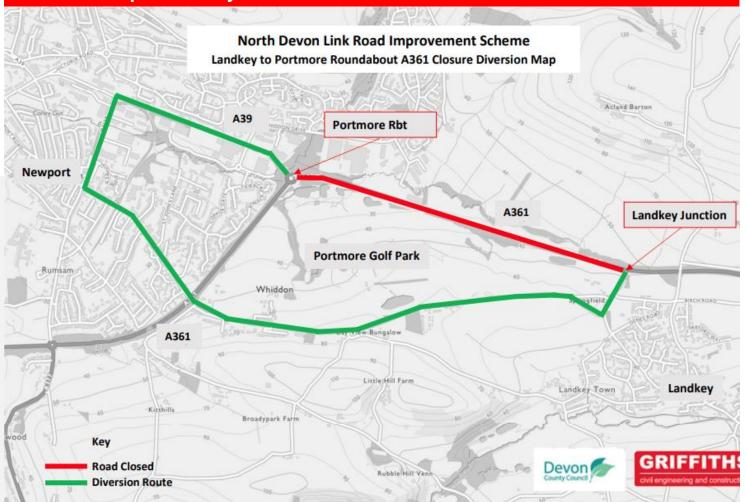


Night Closures – Landkey Roundabout to Portmore Roundabout – Feb 2024

Road closures are required to allow the removal of temporary barriers installed along the route, completion of upgrades to the existing drainage network and resurfacing. We apologise for any inconvenience.

Day / Date	Start	Finish
Mon: 12.02.24	8pm	Tues: 13.02.24 - 6am
Tues: 13.02.24	8pm	Wed: 14.02.24 - 6am
Wed: 14.02.24	8pm	Thur: 15.02.24 - 6am
Thur: 15.02.24	8pm	Fri: 16.02.24 - 6am
Fri: 16.02.24	8pm	Sat: 17.02.24 - 6am

Diversion Map - Landkey Roundabout to Portmore Roundabout



Further Bulletins will be issued regularly to give more details and confirm dates





